Strategic Plan for the Canal Waterfront District in the Village of Phoenix

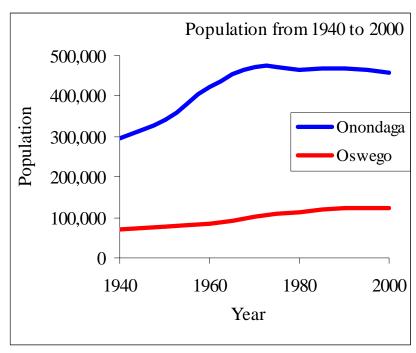
Presentation to the VRC November 27, 2006

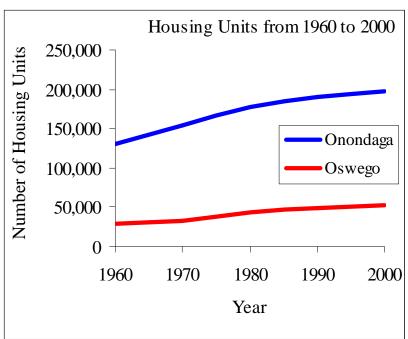
Elements of the Strategic Plan

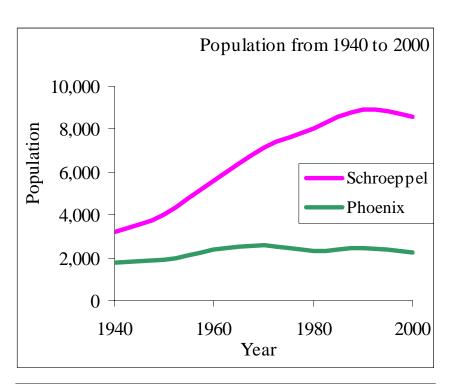
- Part One: Introduction to the Study Area
 - Population, economic, socio-demographic indicators
 - History
 - Tourism/Relation to the Canal
- Part Two: Revitalization Strategy
 - Who is the VRC
 - Recommendations
 - Public Input
- Part Three: Implementation Plan
 - Short, medium and long term goals
 - Responsible parties
 - Potential funding sources

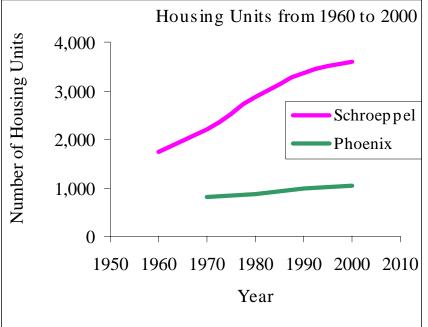
Part One: Introduction

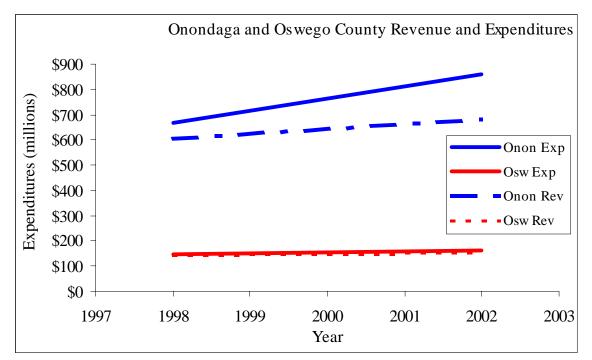


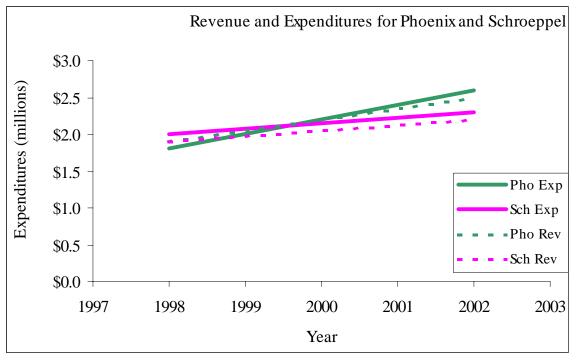


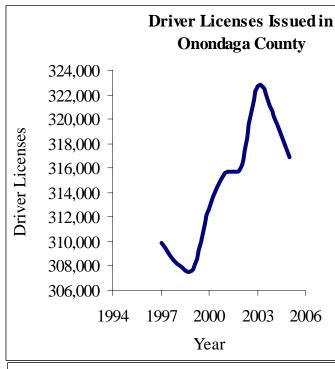


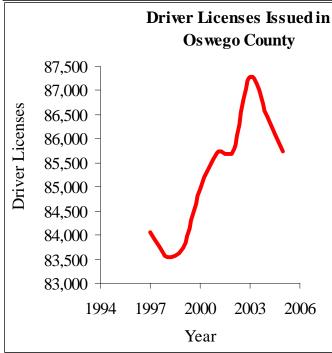


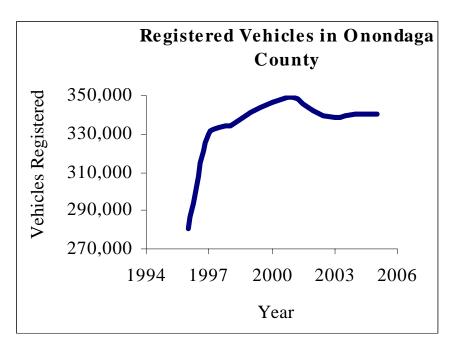


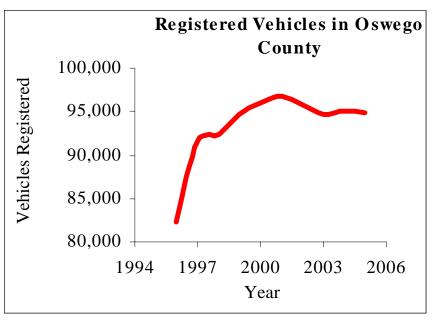


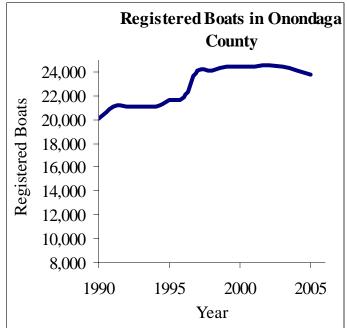


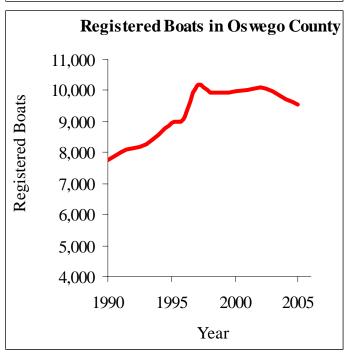


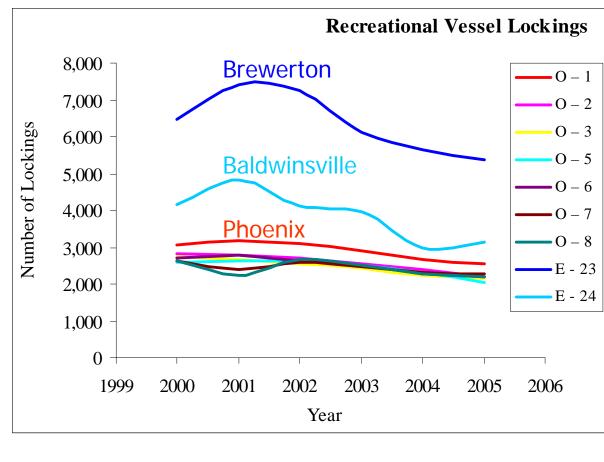












Part Two: Recommendations

VRC Meetings and Activities
Public Comments
Survey Results



















Part Three: Implementation

Who What When

How

Where

Recommendation	Priority	Involved Parties	Timeframe
Repair riverbank near Bridge House	High	Village DPW, Canal Corp	Spring 2007
Install additional dockage on north side of river east of the lock	High	Village DPW, Canal Corp	Summer 2007
Upgrade and expand electrical and water service along north shore and at the Bridge House	High	Village DPW	Summer 2007
Install business directory and welcome sign on concrete abutments in the river	High	Local businesses, Village and Canal Corp	Spring 2007
Install floating docks near existing gazebo	Medium	Village DPW, Canal Corp, BridgeHouse Brats	Spring 2008
Convert existing gazebo to Visitor's Center, bath house and museum	Medium	Village DPW, Canal Corp, BridgeHouse Brats, Historical Society	Spring 2008
Install walking/river overlook trail system on Lock Island	Medium	Village DPW, TNC, garden club	Summer 2008